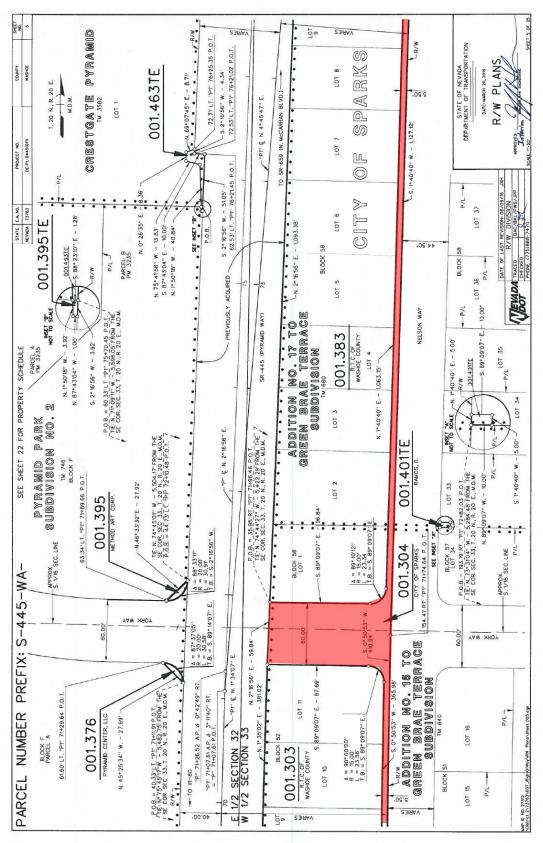


Attachment "A Proposed Public Right-of-Way Abandonment

Page 1 of 10



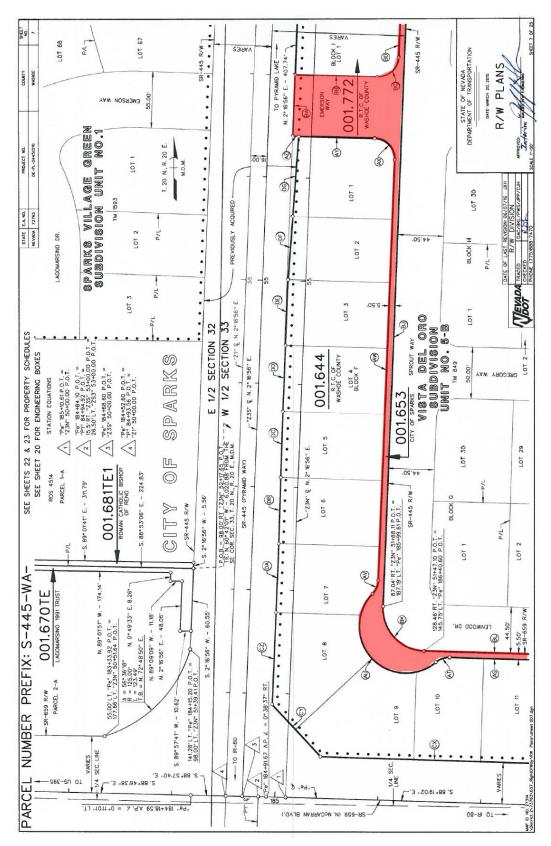
Attachment "A Proposed Public Right-of-Way Abandonment

ray<del>u</del>∠ui iu

HEET 6 OF 25 NO -395-2U 01 -10 18-80 SR-659 (N. McCARRAN BLVD.) STATE OF NEVADA DEPARTMENT OF TRANSPORTATION TO PYRAMID LAKE -S. 88° 46'38" E 404.41 R/W PLANS ы SR-659 R/W S. 52° 53'37" E 29.00' COUNTY VASHOE 014.355 DATE: MARCH 20, 2015 S. 88° 18'30" E. - 1,018.44 R.T.C. OF WASHOE COUNTY 29.4 -S. 89\* 09'14" E. - 1,051.12' N. 46° 59'26" E. - 29.90' BLOCK 64 LOT 1 -N. 1\* 40'39" E. - 94.86 -S. 89° 09'30" -N. 2- 16:56" E. - 50.07" APPROVED: TIE: N. 63° 49'37" W. - 5,920.03' FROM THE SE COR. SEC. 33, T. 20 N. R. 20 E. M.D.M. P.O.B. - 120'49' LT. "IPI'I'83+75.46 P.O.T. S M M PROJECT NO. N. 88° 46'38" W. - 427.91 E-PL-0445 001.527TE2 001.527TE3 81.50' LT. "P1" 83+48.33 P.0.T. 144.84' RT. "Pe" 183+99.91 P.0. STATE E.A.NO. NEVADA 73763 T. 20 N., R. 20 E. YAW 3 6 DATE OF LAST REVISION: 06/09/ R/W DIVISION MOM A = 89° 09'55" R = 41.00' L = 63.81' S. 87° 43'04" E. - 2.00' LOT 4 N. 89\* 09'07" W. - 84.87" A = 71° 27'58" 104. R = 30.00' L = 37.42' T.8. = N. 72° 25'20' E.  $A = 90^{\circ} 49'48''$  R = 15.00' L = 23.78'114.01" RT. "P1" 82+95.63 P.0.T. = 200.55" RT. "Pe" 185+96.03 P.0.T. LOT 18 LOT 26 CODOT RACED CHECKED PHONE (77 "P1" 83+37.05 P.0.T. = "Pe" 186+36.42 P.0.T. SEINAN -P/L Vd. GITY S. 2° 16'56" W. - 96.92' MERCANTILE 26 PREVIOUSLY ACQUIRED SEE SHEETS 22 & 25 FOR PROPERTY SCHEDULES GREEN BRAE TERRACE SUBDIVISION LOT 19 LOT 31.50' VARIES P/L 153.98' RT. 159.55' RT. TM 3477 09'9 001.304 CITY OF SPARKS LOT 20 L0T 15 87° 43'04" E. - 5.00' N. 1° 01'53" E. - 45.35 .05'+1 sparks 2º 16'56" E. - 10.00' S. 2° 16'56" W. - 10.00' г"Р1" € N. 2° 16'56" Е. P/L-- "P" E N. 2° 16'56" N. 87° 43'04" W. - 2.00' b = 66°04'42"
 R = 30.00'
 L = 34.60'
 T.B. = N. 11° 27'46" N. 88° 12'28" W. - 15.20' P.O.B. 81.50' LT "PI" 81+00.51 P.O.T. TIE: N. 66" 09"50" W. - 5,777 83" TO THE 'SE. COR. SEC. 33, T. 20 N., R. 20 E., M.D.M. BLOCK 57 -N. 2\* 16'56" E. - 1,093.38' P.O.B. = 168.36'RT "PI" 77+42.60 P.O.T TIE = N.68° 47'57' W. - 5420.71'TO TH SE COR. SEC. 33, T. 20 N., R. 20 E., M.D.M + T/d W/S LOT 21 LOT 14 NELSON WAY SCALE 001.492PE NOT TO -- P/L P/L -- S.30' SR-445 (PYRAMID WAY) 001.383 001.527TE1 R.T.C. OF WASHOE COUNTY -S. 1º 40'40" W. - 7.00' SPARKS MERCANTILE, LP -S 1\* 40'40" W. - 1,127.12' .00 BLOCK 58 LOT 13 L0T 3 • • • • • 1° 40'40" E. - 7.00 001.527TE1 P.0.B. = 8150'LT. "PT" 79+12.46 P.0.T. TE: N.67\*5507" W. - 5.711.43 FROM THE SE COR. SEC. 33, T. 20 N., R20 E., M.D.M. N. 87° 43'04" W. - 5.00' LOT 2 N. 1º 40'40" E. - 1.063.15\* A = 90° 40'35" R = 20.00' L = 31.65' T.B. = S. 88° 20'52" E. 33 SECTION 32 PREFIX: S-445-WA-23 SECTION 01 12 LOT INSET NOT TO PIL ŝĝ 26 SEE INSET NO. P/L -E 1/2 SE 1/4 W 1/2 SW 1/4 S. 1° 40'40" P.0.B. = 79.27'LT."P1" 77+76.66 P.0.T. TIE: N. 69\* 00.38" W. - 5.667.98 FROM THE SE COR. SEC. 33., T. 20 N., R. 20 E., M.D.M. S. 1° 40'40" PI" 78+29.93 AP. E LOT 24 LOT 5.30' ADDITION S. 88\* 19'40" E. - 5.30 001.491PE PIL N. 88° 19'20" ≥ ROBERTA LANE 55.00' PT" & N. 4° 45'47" 9 LOT 25 LOT NUMBER .05 5 REZA, L. 4 P/L .09 100.34' LT, "P1" 77+95.78 P.O.T CRESTGATE PYRAMID 001.463PE SYCAMORE GARDENS LOT N. 43° 00'34" W. 28.45' -SR-445 R/W 26 SEL -SR-445 R/W ROS 3706 STIN LOT PARCEL TM 3582 LOT 1 -TO IR-80 • ķ 1/d NSET MAP ID NO. 27313 VDistrict 217376310 ũ LOT 8 335 27 •

Attachment "A Proposed Public Right-of-Way Abandonment

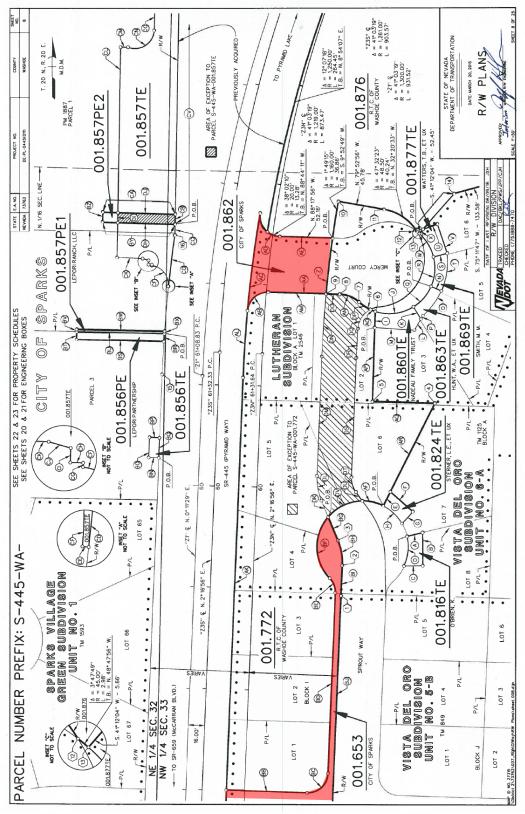
Page 3 of 10



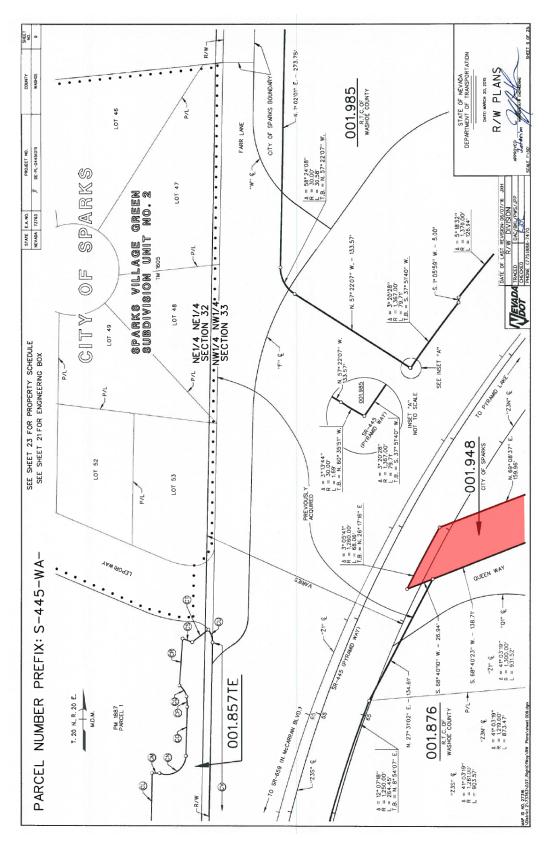
Attachment "A Proposed Public Right-of-Way Abandonment -

Page 4 of 10

Attachment "A
Proposed Public Right-of-Way Abandonment

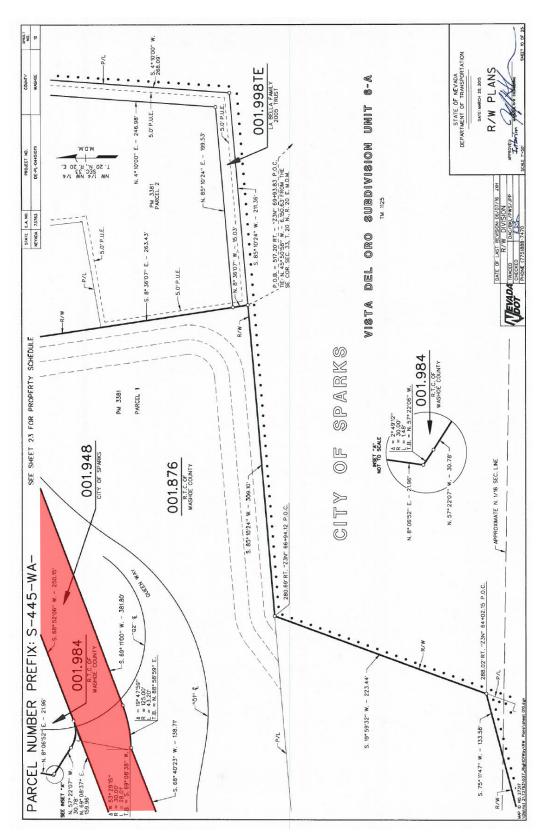


Page 5 of 10



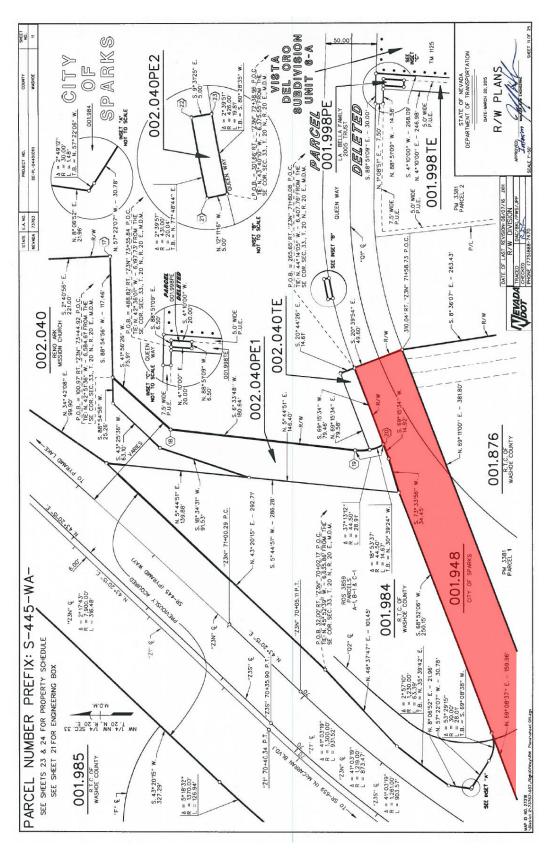
Attachment "A - Proposed Public Right-of-Way Abandonment

Page 6 of 10



Attachment "A Proposed Public Right-of-Way Abandonment

Page 7 of 10



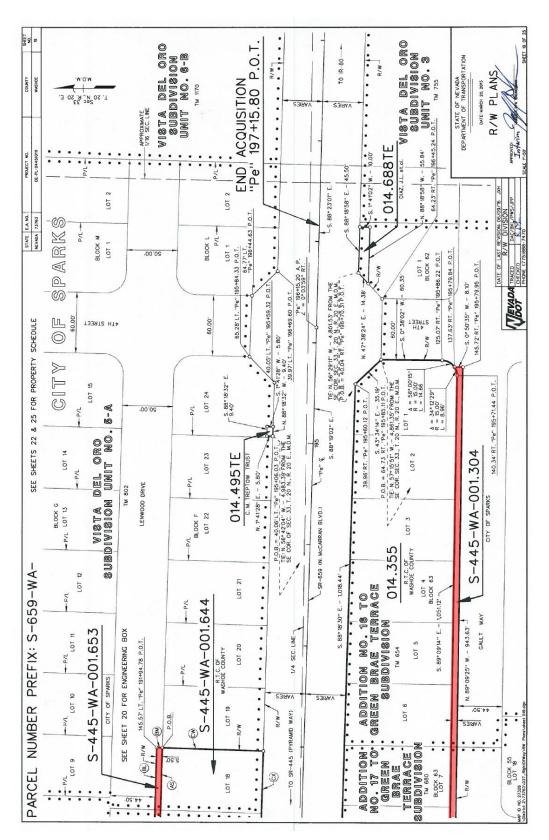
Attachment "A Proposed Public Right-of-Way Abandonment

Page 8 of 10

SHEET NO. STATE OF NEVADA DEPARTMENT OF TRANSPORTATION S-445-WA-001.653 R/W PLANS COUNTY WASHOE DATE: MARCH 20, 2015 VISTA DEL ORO SUBDIVISION <sup>2</sup> UNIT NO. 5-B S-445-WA-001.644 CITY OF SPARKS R.T.C. OF WASHOE COUNT Interim . PROJECT NO. DE-PL-0445(011) TM 849 BLCCK G - D/I -PILT PAL ~ LOT 3 LOT 5 LOT 1 LOT 7 LOT 4 - T/d LOT 2 P/L-P/L-LOT 8 P/L-NOISINI 06/08/ STATE E.A.NO. NEVADA 73763 R/W DATE OF LAST LENWOOD DRIVE P -R/W **UPEVADA** S LOT 10 LOT 12 BLOCK F LOT 13 L0T # LOT 14 12 ø LOT 17 SEE SHEETS 22 & 25 FOR PROPERTY SCHEDULE LOT LOT 3 -(YAW QMAAY9) 244-92 OT MCCARRAN BLAD.) & N) 659-85 S. 89• 0412" E. 190 -1/+ SEC. LINE **SEVIOUSLY** 08-9 0T S. 88° 18'30" E. - 1,018.44 -S. 89° 09'14" E. - 1,051.12' BLOCK 63 LOT 11 LOT 12 LOT 10 15 LOT 14 LOT 8 LOT 13 LOT 9 LOT R/W-BRAE YAW TJUAĐ R/W-943.63\* S-445-WA-001.304 ADDITION NO. 17 TO GREEN TERRACE SUBDIVISION N. 89° 09'25" W. S-659-WA-014.355 LOT 17 BLOCK 57 LOT 18 BLOCK 56 LOT 16 L0T 15 R.T.C. OF WASHOE COUNTY LIVA P/L-CITY OF SPARKS TM 680 WAP ID NO. 27325 VOIstrict 2/73763\037\_RightOfWoy\RW Plans\sheet 018.49n CITY OF SPARKS NE 1/4 SE 1/4 SW 1/4 NE 1/4 SEC. 33 T. 20 N., R. 20 E. M.D.M. CITY

Attachment "A - Proposed Public Right-of-Way Abandonment

Page 9 of 10



Attachment "A
- Proposed Public Right-of-Way Abandonment

Page 10 of 10